

Figure 9.10 CH7: Tom a'Chaistel Dun, Teatle Water (SM 4209)

Creag Dhubh to Dalmally 275 kV Connection

RAMBOLL

OS reference: Eye Level: Direction of view: Horizontal field of view: 213012 725029 102m AOD SE (90° cylindrical projection)

Camera:
Lens:
Camera height:
Date:

Nikon D750 50mm (Nikon AF 50mm f/1.4) 1.5m AGL 25/10/2021







Addanaiseig To Cromnog Ellean
a' Chomhraidh
Cramnog Fier Church
(Form) Church
(rems of) Inishail

OS reference:
Eye Level:
Direction of view:
Horizontal field of view:

213012 725029 102m AOD SW (90° cylindrical projection)

Camera: Lens: Camera height: Nikon D750 50mm (Nikon AF 50mm f/1.4) 1.5m AGL 25/10/2021 Figure 9.10
CH7: Tom a'Chaistel Dun, Teatle Water (SM 4209)

Creag Dhubh to Dalmally 275 kV Connection



Creag Dhubh to Dalmally 275 kV Connection

RAMBOLL

OS reference: Eye Level: Direction of view:

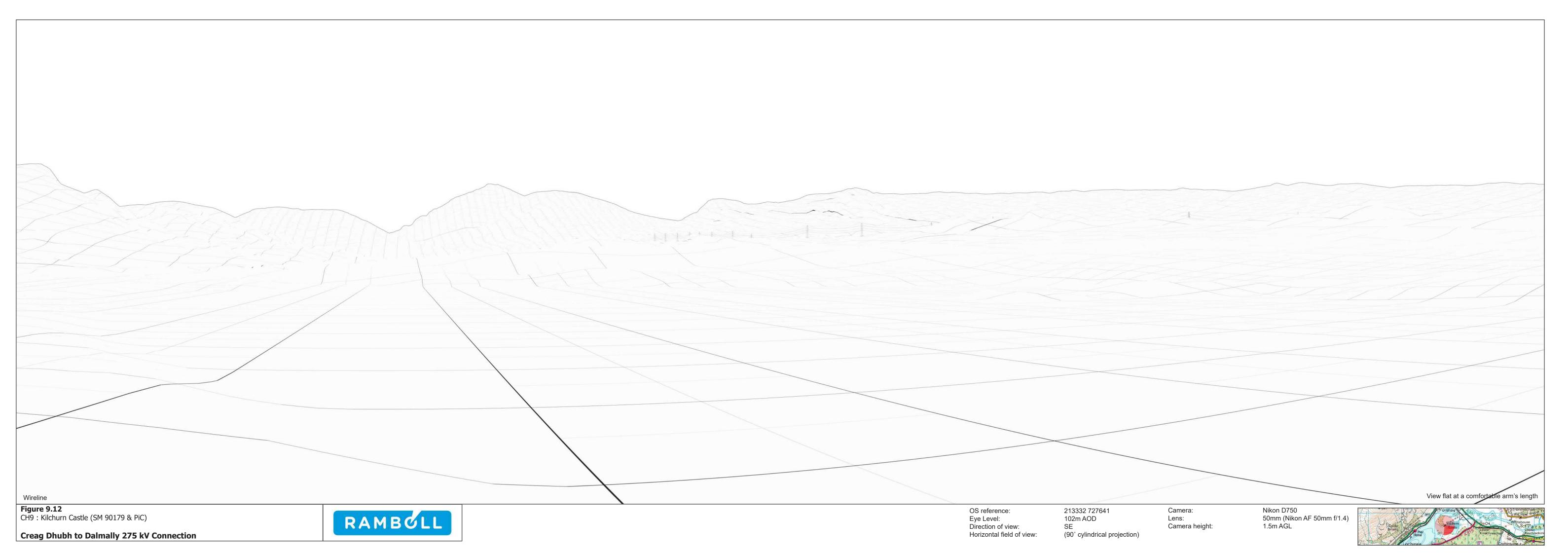
217181 724425 102m AOD SE (90° cylindrical projection)

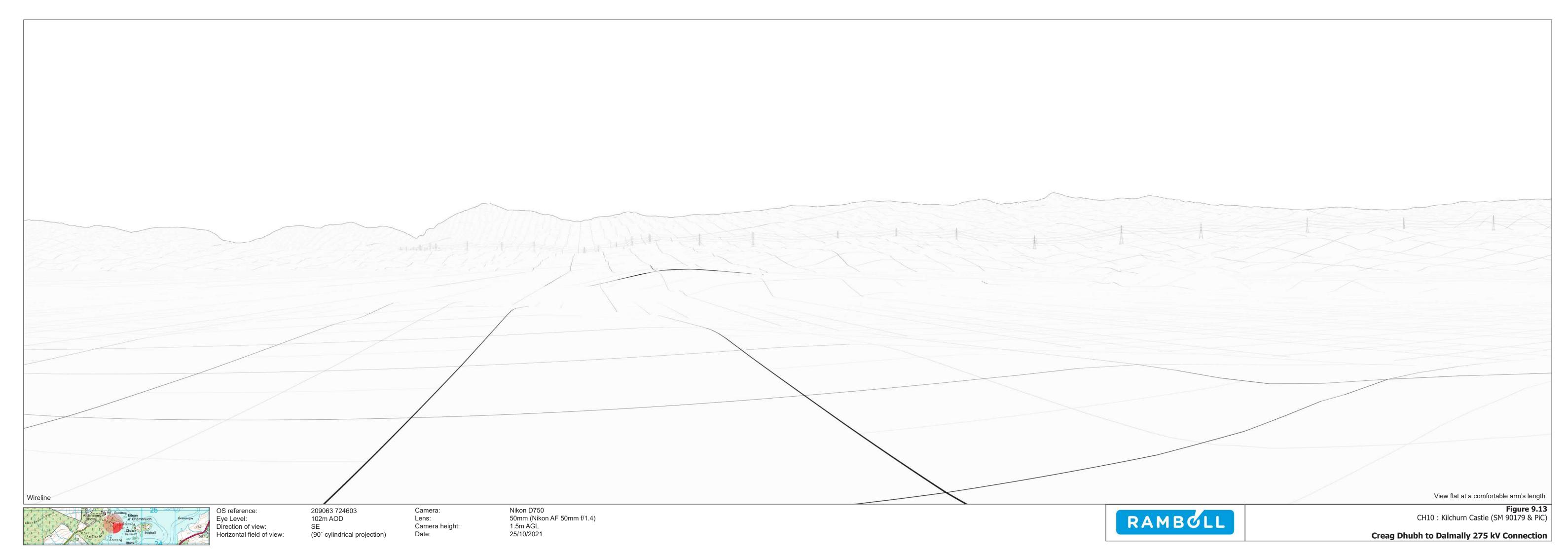
Camera: Lens: Camera height:


Nikon D750 50mm (Nikon AF 50mm f/1.4) 1.5m AGL 24/08/2021 13:33
















Photomontage View with proposed OHL

Figure 9.16

CH13: Tom a'Chaistel Dun, Teatle Water (SM 4209)

Creag Dhubh to Dalmally 275 kV Connection

RAMBOLL

OS reference:
Eye Level:
Direction of view:
Horizontal field of view:

214430 725860 102m AOD SE (90° cylindrical projection) Camera: Lens: Camera height:

Nikon D750 50mm (Nikon AF 50mm f/1.4) 1.5m AGL









OS reference:
Eye Level:
Direction of view:
Horizontal field of vie

214430 725860 102m AOD SW (90° cylindrical projection) Camera: Lens: Camera height: Nikon D750 50mm (Nikon AF 50mm f/1.4) 1.5m AGL

RAMBOLL

Figure 9.16 CH13 : Tom a'Chaistel Dun, Teatle Water (SM 4209)

Creag Dhubh to Dalmally 275 kV Connection