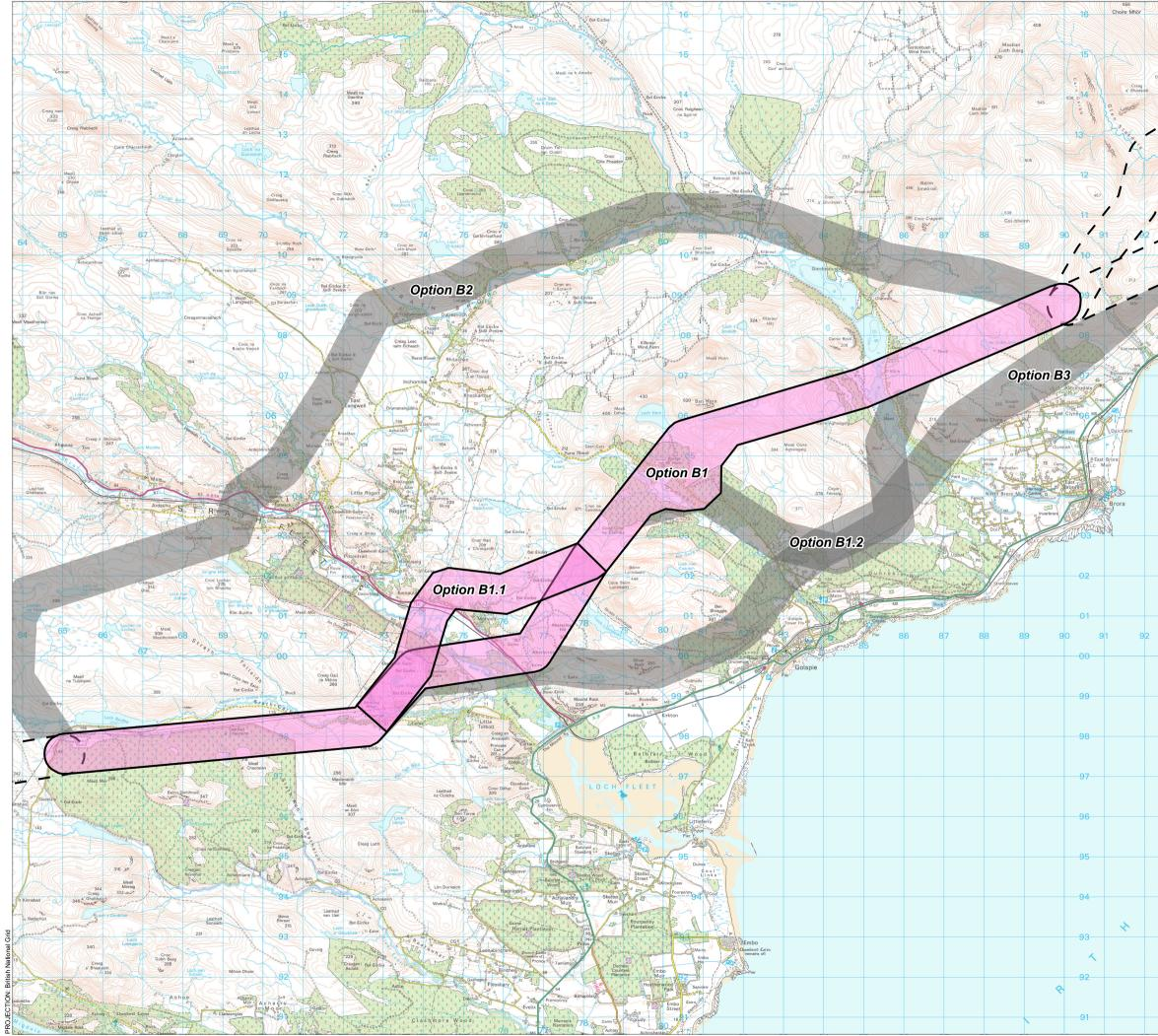


Source: Candmark Information Group Limited and/or its Data Suppliers (All rights reserved 2010); Contains public sector information licensed under the Open Government Licence v3.0.

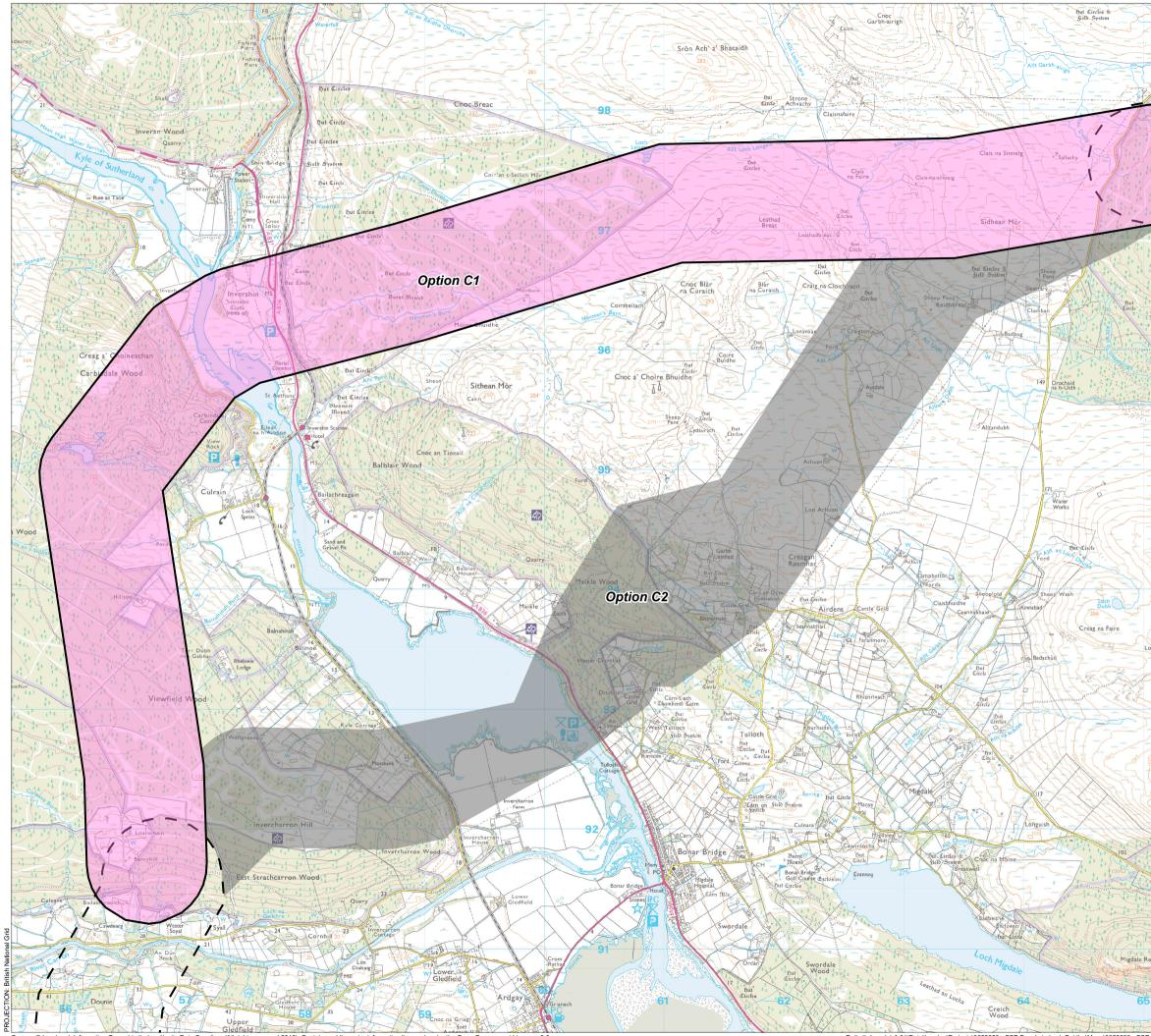
Path: \\uksprdgisfs01\Data\London\Projects\0652629 - SSE Beauly to Loch Buidhe\Maps\0652629 - SSE Beauly to Loch Buidhe - EIA - Figures.aprx / 0652629 - SSE Beauly to Loch Buidhe - EIA Routes and Alternatives - A01



Source: © Landmark Information Group Limited and/or its Data Suppliers (All rights reserved 2010); Contains public sector information licensed under the Open Government Licence v3.0.

Path: \\uksprdgisfs01\Data\London\Projects\0652629 - SSE Beauly to Loch Buidhe\Maps\0652629 - SSE Beauly to Loch Buidhe - EIA Routes and Alternatives - A01

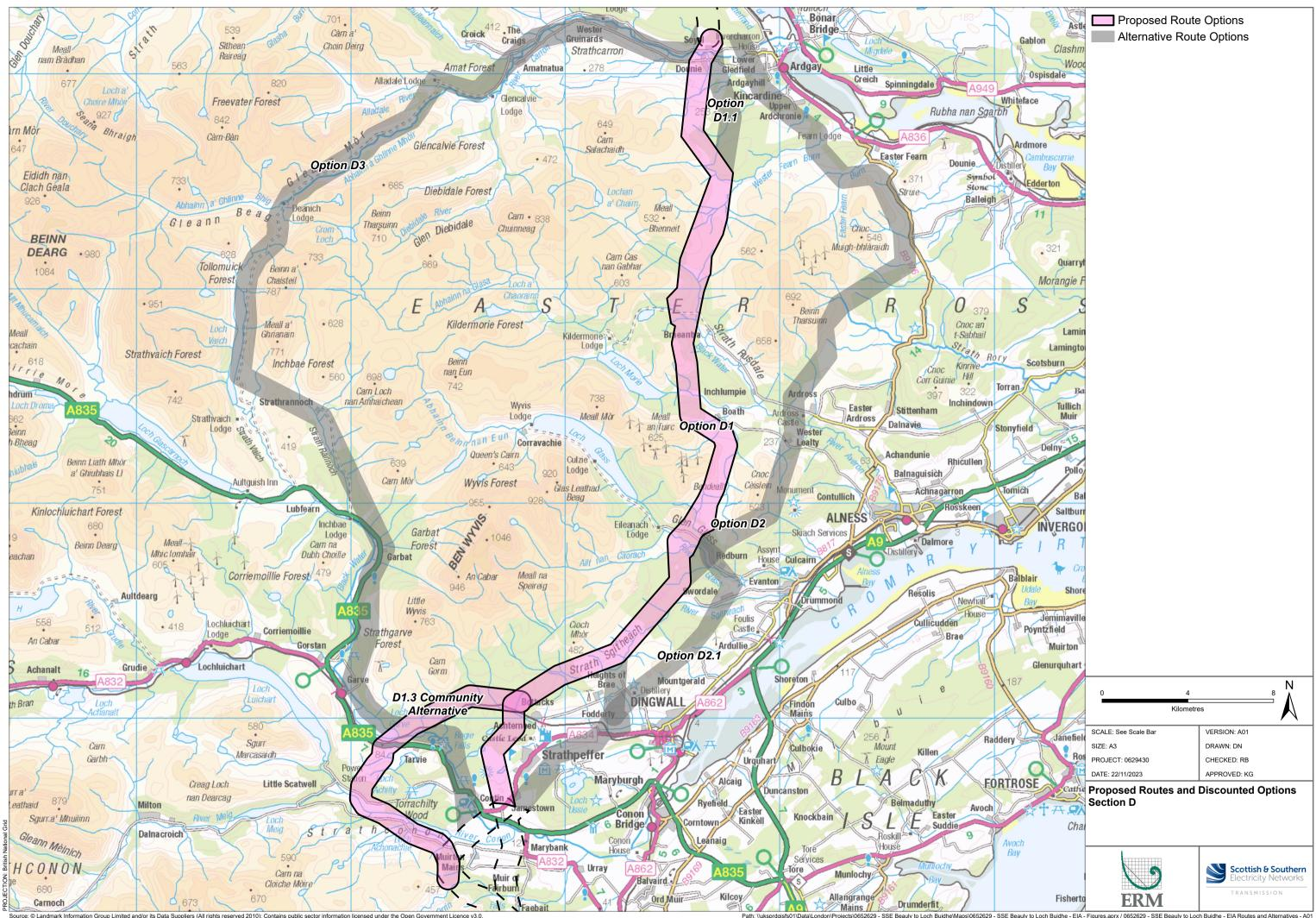
sen Ganez	# 272D	123		
628	The second secon	16	Proposed Route	
.628 Beinn D	horain	FR	Alternative Rout	te Options
-50	Dach Hills: Miles	28		
		131		
uim Dearg		21		
100	15	X		
35		1		
1	A	SY 1		
Cobar	Wikeasain - C			
	Store W-	E C		
		Call Call		
Creag a' Chrionaich	Cres	ig ach		
Chrionaich				
32	297 concina h-Iolaire	$\mathbb{N}$		
(ED)	L	thbeg		
$(\lambda)$	N	ian' s		
		1		
	25	15		
	2/100	Pa		
Ballinread				
MS	H			
26				
Y.S	ž			
عدي <sub>ر</sub>				
0	3 9	94		
9	5 5	24		
				_ N
			0 2.5	<sup>5</sup>
			Kilometre	es 💫
				/ 1
			SCALE: See Scale Bar	VERSION: A01
			SIZE: A3	DRAWN: DN
			PROJECT: 0629430	CHECKED: RB
			DATE: 22/11/2023	APPROVED: KG
			Proposed Routes and	Discounted Options
			Section B	
			1	
				Scottish & Southern
				Scottish & Southern Electricity Networks
			ERM	Scottish & Southern Electricity Networks

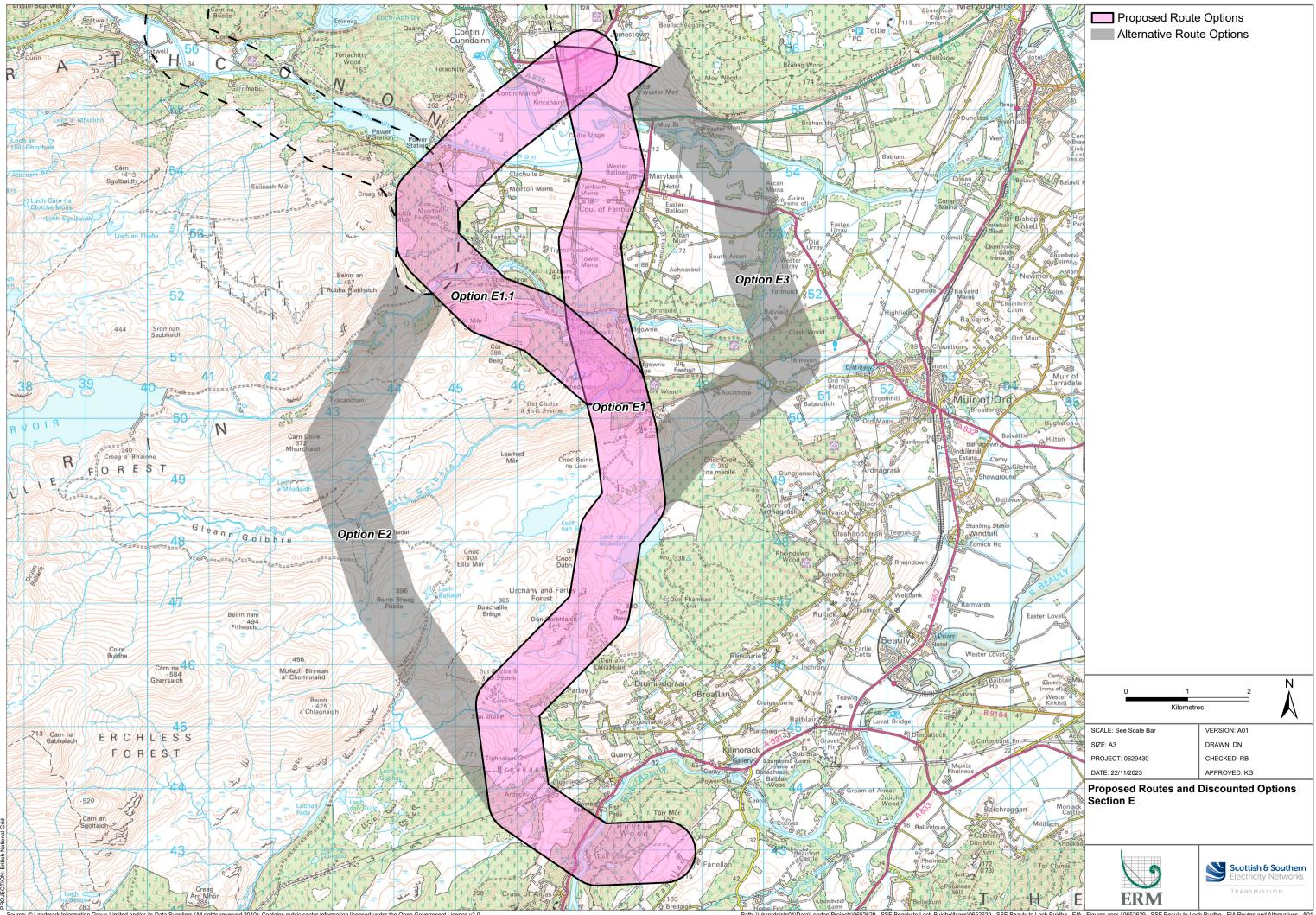


Source: © Landmark Information Group Limited and/or its Data Suppliers (All rights reserved 2010); Contains public sector information licensed under the Open Government Licence v3.0.

Path: \\uksprdgisfs01\Data\London\Projects\0652629 - SSE Beauly to Loch Buidhe\Maps\0652629 - SSE Beauly to Loch Buidhe - EIA - Figures.aprx / 0652629 - SSE Beauly to Loch Buidhe - EIA Routes and Alternatives - A01

		<b>A</b> <i>i</i>
	Proposed Route	e Options
and the state and 170 to the		
for the start of t	Alternative Rout	
Junion V		
FB		
June		
and the second s		
4 4 1 4 4 4 4		
1 1 1 1 1 1 1 1 1 1 1 1 1 1 1 1 1 1 1		
* 1 ** **		
** X ** ** **		
** ** ***		
A A A A A A A A A A A A A A A A A A A		
1 the second and		
the state of the state		
The stand in the		
But At At		
The state Toy		
and the state of the set		
A Comment of the second		
1 A CO 12		
the state		
At a start		
A A Contraction of the Contracti		
and and a set of the s		
and a state of the		
081		
adding adding adding		
Leathad na Ca		
alline anno anno anno anno		
and a second and a second and a second		
Aller aller		
all the party of the control of the		
with and a second secon		
source and		
attitue attitue attitue		
ORCORE AND		
OBC OBC OBC OBC OBC OBC OBC OBC OBC OBC		
OBC OBC OCC DOC Creas a' 346		
Creag a'		
Blàn Lòn		
Blàn Lòn		
Blin Lon		
Blàn Lòn		
Bian Làn han a' Ghobhair Sign		
Blàn Lòn		
Blân Lôn hàn a' Ghobhair 200		
Blân Lôn hàn a' Ghobhair 200		
Bian Làn han a' Ghobhair Sign		
Bian Làn han a' Ghobhair Sign		N
Bian Làn han a' Ghobhair Sign	0 0.85	1.7 N
Bian Làn han a' Ghobhair Sign		1.7
Bian Làn han a' Ghobhair Sign	0 <u>0.85</u> Kilometre	1.7
Blàn Lòn hàn a' Ghobhair 200		1.7
Blân Lôn hàn a' Ghobhair 200		1.7
Bian Làn han a' Ghobhair Seo Oblight Seo Oblight Seo	Kilometre SCALE: See Scale Bar	1.7 s VERSION: A01
Blàn Lòn hàn a' Ghobhair 200	Kilometre	
Blàn Lòn hàn a' Ghobhair 200	Kilometre SCALE: See Scale Bar SIZE: A3	VERSION: A01 DRAWN: DN
Blàn Lòn hàn a' Ghobhair 200	Kilometre SCALE: See Scale Bar SIZE: A3 PROJECT: 0629430	VERSION: A01 DRAWN: DN CHECKED: RB
Blàn Lòn hàn a' Ghobhair 200	Kilometre SCALE: See Scale Bar SIZE: A3	VERSION: A01 DRAWN: DN
Blàn Lòn hàn a' Ghobhair 200	Kilometre SCALE: See Scale Bar SIZE: A3 PROJECT: 0629430 DATE: 22/11/2023	VERSION: A01 DRAWN: DN CHECKED: RB APPROVED: KG
Blàn Lòn hàn a' Ghobhair 200	Kilometre SCALE: See Scale Bar SIZE: A3 PROJECT: 0629430 DATE: 22/11/2023 Proposed Routes and	VERSION: A01 DRAWN: DN CHECKED: RB APPROVED: KG
Bia Lòn han a' Ghobhair 200 Créag a	Kilometre SCALE: See Scale Bar SIZE: A3 PROJECT: 0629430 DATE: 22/11/2023	VERSION: A01 DRAWN: DN CHECKED: RB APPROVED: KG
Bia Lòn han a' Ghobhair 200 Créag a	Kilometre SCALE: See Scale Bar SIZE: A3 PROJECT: 0629430 DATE: 22/11/2023 Proposed Routes and	VERSION: A01 DRAWN: DN CHECKED: RB APPROVED: KG
Bia Lòn han a' Ghobhair 200 Créag a	Kilometre SCALE: See Scale Bar SIZE: A3 PROJECT: 0629430 DATE: 22/11/2023 Proposed Routes and	VERSION: A01 DRAWN: DN CHECKED: RB APPROVED: KG
Bia Lòn han a' Ghobhair 200 Créag a	Kilometre SCALE: See Scale Bar SIZE: A3 PROJECT: 0629430 DATE: 22/11/2023 Proposed Routes and	VERSION: A01 DRAWN: DN CHECKED: RB APPROVED: KG
Bia Lòn han a' Ghobhair 200 Créag a	Kilometre SCALE: See Scale Bar SIZE: A3 PROJECT: 0629430 DATE: 22/11/2023 Proposed Routes and	VERSION: A01 DRAWN: DN CHECKED: RB APPROVED: KG
Bia Lòn han a' Ghobhair 200 Créag a	Kilometre SCALE: See Scale Bar SIZE: A3 PROJECT: 0629430 DATE: 22/11/2023 Proposed Routes and	VERSION: A01 DRAWN: DN CHECKED: RB APPROVED: KG
Bia Lòn han a' Ghobhair 200 Créag a	Kilometre SCALE: See Scale Bar SIZE: A3 PROJECT: 0629430 DATE: 22/11/2023 Proposed Routes and	VERSION: A01 DRAWN: DN CHECKED: RB APPROVED: KG
Bia Lòn han a' Ghobhair 200 Créag a	Kilometre SCALE: See Scale Bar SIZE: A3 PROJECT: 0629430 DATE: 22/11/2023 Proposed Routes and	I.7 version: A01 DRAWN: DN CHECKED: RB APPROVED: KG Discounted Options
Bia Lòn han a' Ghobhair 200 Créag a	Kilometre SCALE: See Scale Bar SIZE: A3 PROJECT: 0629430 DATE: 22/11/2023 Proposed Routes and	I.7 version: A01 DRAWN: DN CHECKED: RB APPROVED: KG Discounted Options
Bia Lòn han a' Ghobhair 200 Créag a	Kilometre SCALE: See Scale Bar SIZE: A3 PROJECT: 0629430 DATE: 22/11/2023 Proposed Routes and	VERSION: A01 DRAWN: DN CHECKED: RB APPROVED: KG
Bia Lòn han a' Ghobhair 200 Créag a	Kilometre SCALE: See Scale Bar SIZE: A3 PROJECT: 0629430 DATE: 22/11/2023 Proposed Routes and Section C	I.7 version: A01 DRAWN: DN CHECKED: RB APPROVED: KG Discounted Options
Bia Lòn han a' Ghobhair 200 Créag a	Kilometre SCALE: See Scale Bar SIZE: A3 PROJECT: 0629430 DATE: 22/11/2023 Proposed Routes and	I.7 VERSION: A01 DRAWN: DN CHECKED: RB APPROVED: KG Discounted Options





Source: Candmark Information Group Limited and/or its Data Suppliers (All rights reserved 2010); Contains public sector information licensed under the Open Government Licence v3.0.

Part: \uksprdgisfs01\Data\London\Projects\0652629 - SSE Beauly to Loch Buidhe\Maps\0652629 - SSE Beauly to Loch Buidhe - EIA - Figures.aprx / 0652629 - SSE Beauly to Loch Buidhe - EIA Routes and Alternatives - A01