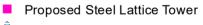


**Tripod Photo** 

## Key

Proposed OHL Alignment



Visualisation Location (VL)

On the minor road between Shiel Bridge and Glenelg, stop at a Scottish Water facility 2.5 km to the east of the junction to Galltair Beach and the Isle of Skye Ferry. The VL is located on the south side of the road, at the entrance of the house named 4 Beolary.

FIGURE V4B-4.1a VL4-1 Glen More Drawing No. - 119026-D-EIA-V4B-4.1a Revision - 1.0.0

Date - 25/08/2022

## **IMAGES FOR LANDSCAPE ASSESSMENT**




Figure V4B-4.1b - Visualisation Location 4-1: Glen More

OS reference: 184125 E 820038 N Nearest proposed tower: 0.45km Ground level: 34.5m AOD Direction of view: 221° Camera: Sony ILCE 7RM3 Focal length: 50mm vertical (27°) x 28mm horizontal (65.5°) Camera height: 1.5m Date: 02/06/2022 Time: 10:49

Drawing No. - 119026-D-EIA-V4B-4.1B-C-1.0.0 Date - 01.08.2022

The images contained on this page and the following are not representative of scale and distance from the actual viewpoint and shows the proposed development in its wider landscape context only.






Figure V4B-4.1d - Visualisation Location 4-1: Glen More
When viewed at a comfortable arms length (approx. 500mm), this printed image is representative of our detailed central vision, but is not representative of scale and distance.



Figure V4B-4.1e - Visualisation Location 4-1: Glen More
This image should be viewed at a comfortable arms length (approx 500mm)